GEOFRAME PROCESSED INTERPRETATION

rocessed FMS Images

FOLD HERE

API Number:

Elevations:

8

무 ::

Job Number:

Well Location Date Logged:

COUNTRY:

9-Oct-2011

Date Processed:

The well name, location and borehole reference data were furnished by the customer.

Using the following logs:

FMS

FIELD: WELL:

COMPANY:

Lamont Doherty

Expedition 336 Site U1382A

Mid Atlantic Ridge

All interpretations are opinions based on inferences from electrical or other measurements and we cannot, and do not guarantee the accuracy or correctness of any interpretation, and we shall not, except in the case of gross or willful negligence on our part, be liable or responsible for any loss, costs, damages or expenses incurred or sustained by anyone resulting from any interpretations made by any of our officers, agents or employees. These interpretations are also subject to Clause 4 of our General Terms and Conditions as set out in our current Price Schedule.

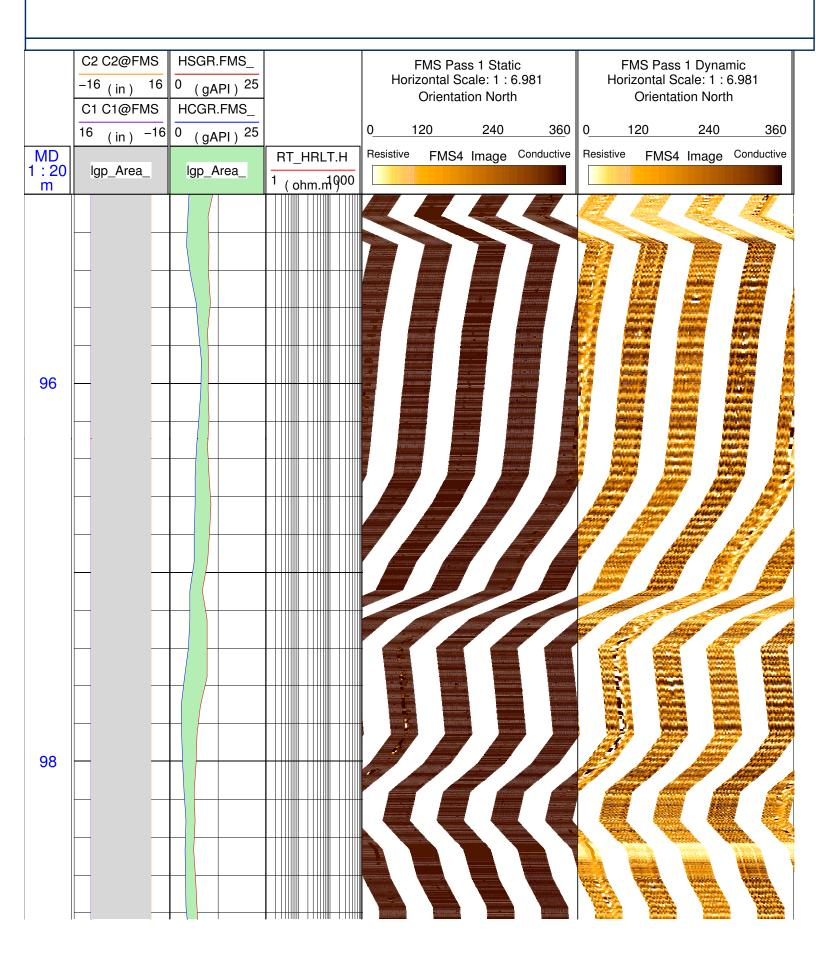
*A Mark of Schlumberger

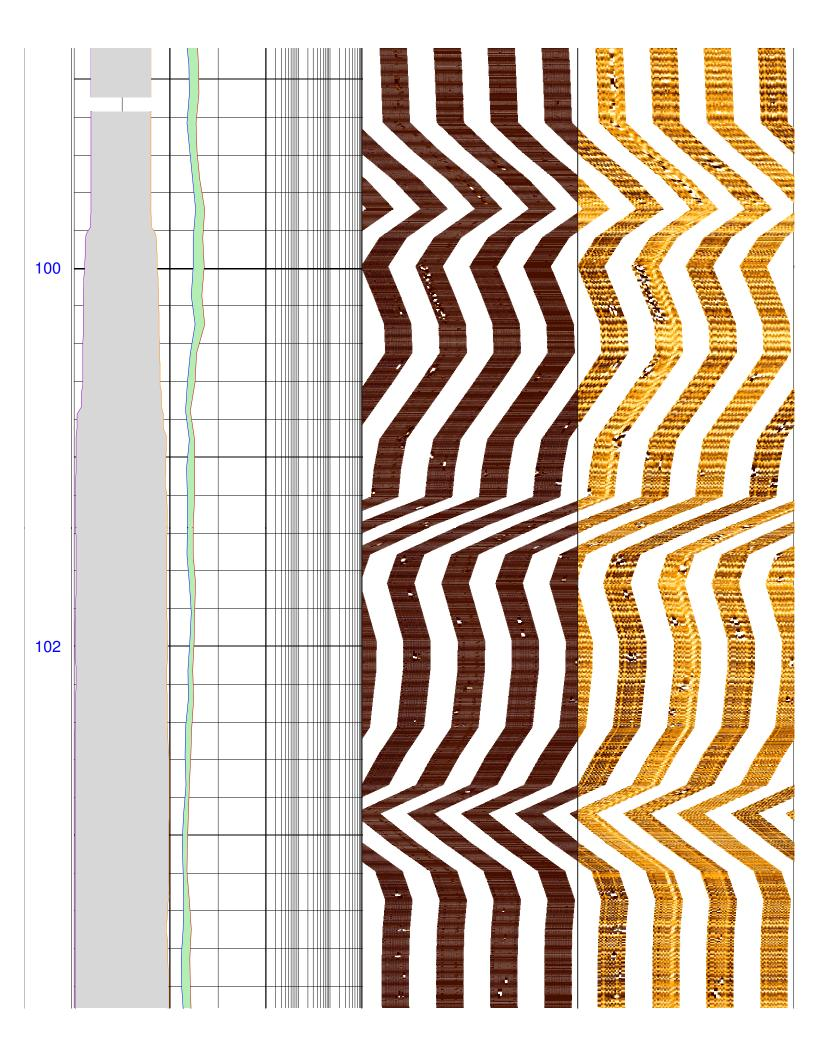
Field Recording:	Location:		Software Version: 19C0-187		Engineer: C. Furman	
Office Recording:	ICS Center:		Baseline:	4.5	Log Analyst:	
Mud and Borehole Measurements:						
Rm @ Measured Temperature:		@	BHT:	100degC	Bitsize:	9.875in
Rmf @ Measured Temperature:		@	Type Fluid in Hole:		Seawater	
Rmc @ Measured Temperature:		@	Mud Density: 1.05g/cm3			


Remarks:


Hole 395A was drilled and had a CORK installed in 1997 during Leg 174. This is a re-cork. Logs conducted to run experimental microbiology tool "DEBI-T" from JPL / USC.

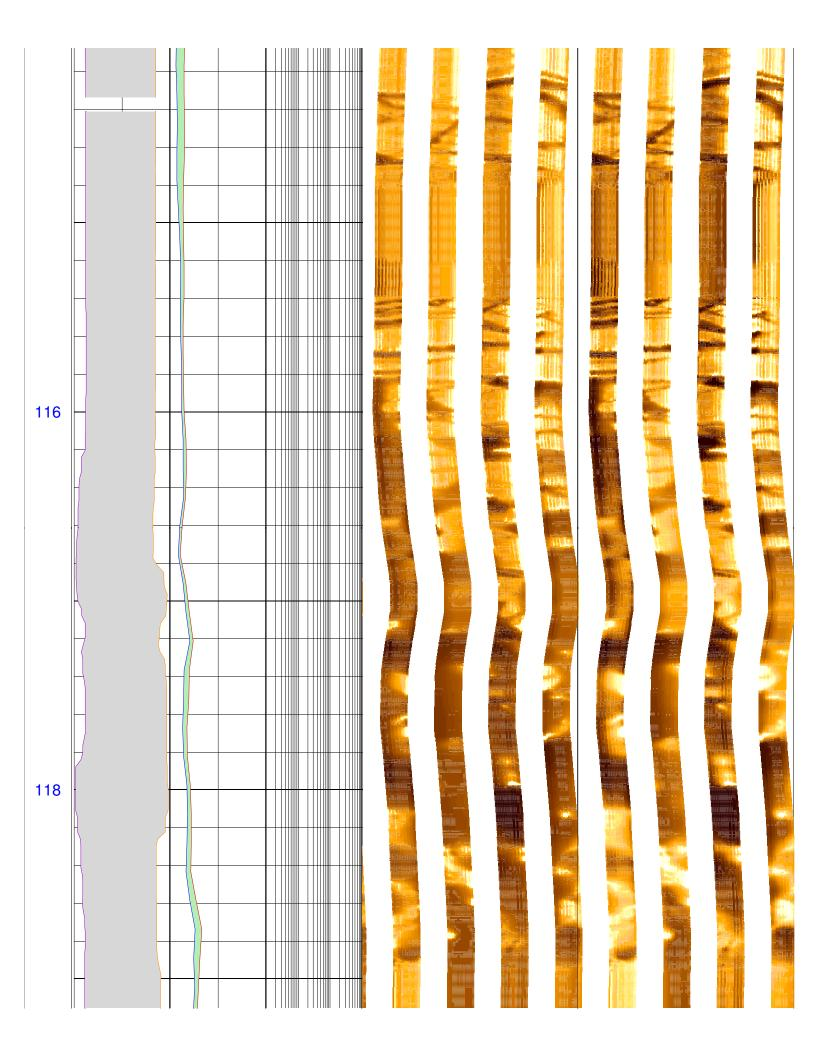
Data depth-shifted and depth-matched. Depth reference: m WMSF. Drill pipe at 58 m WMSF. Water depth at 4497 m WMSF. Average peak-to-peak heave: 0.6 m. Wireline heave compensator not used during the logging operation.

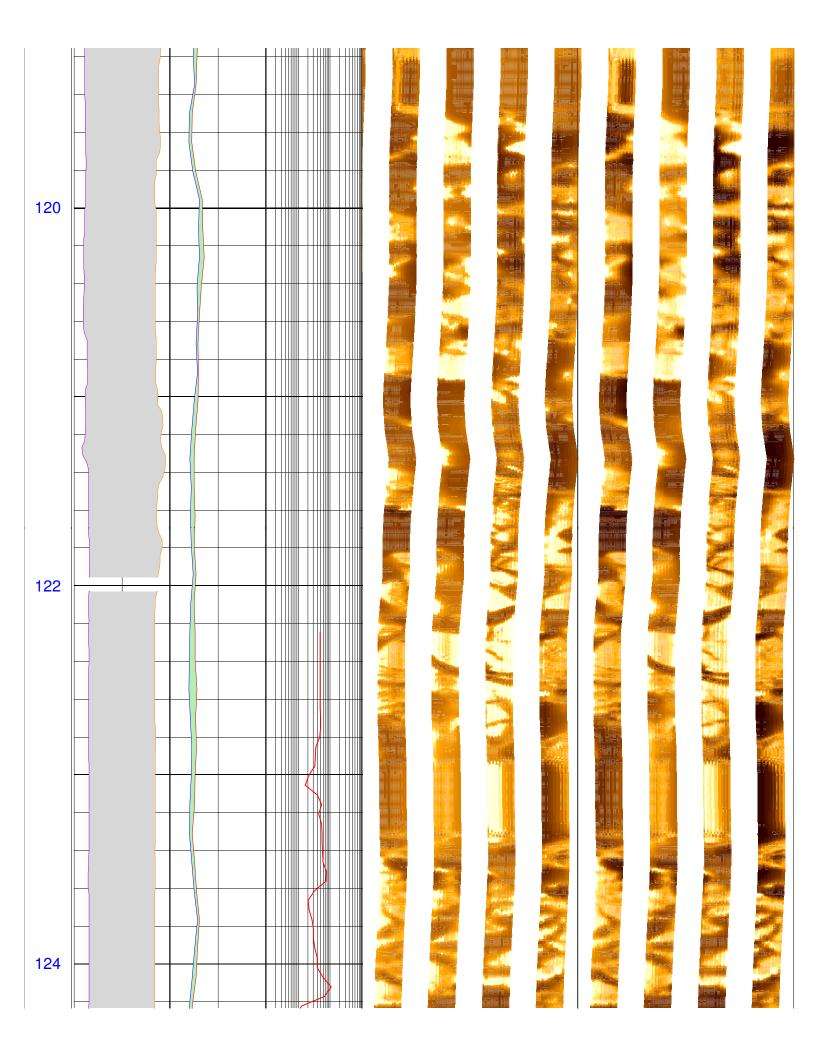


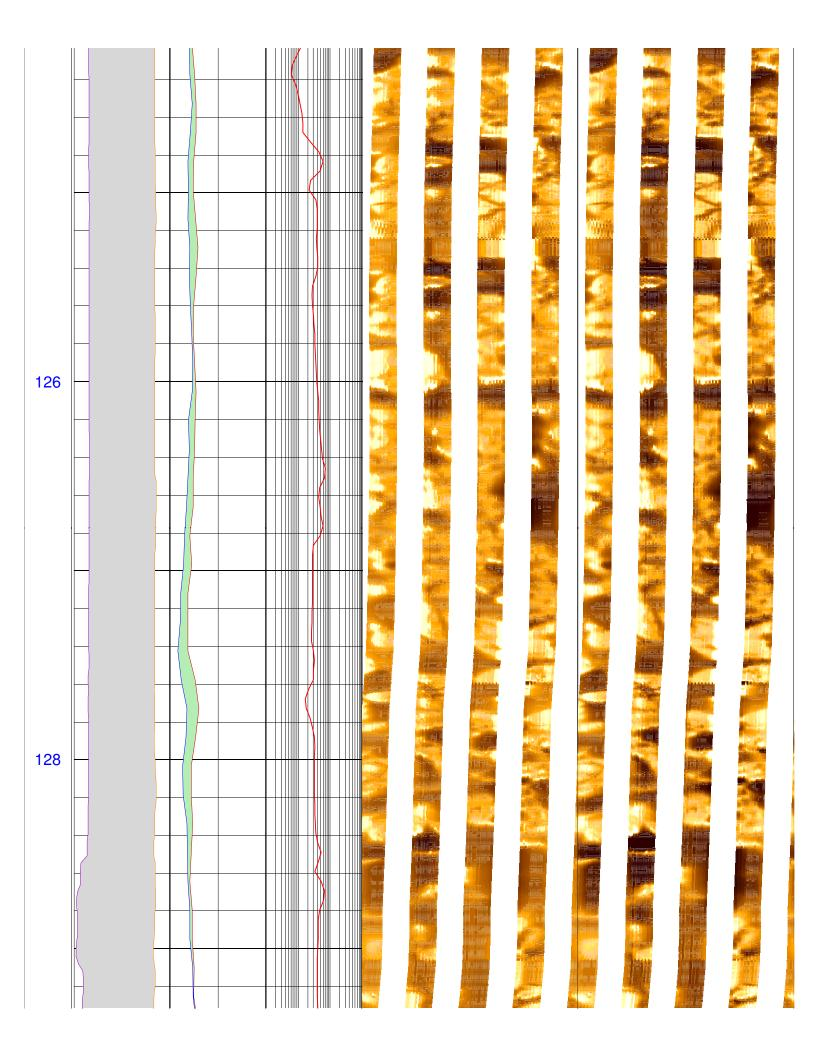


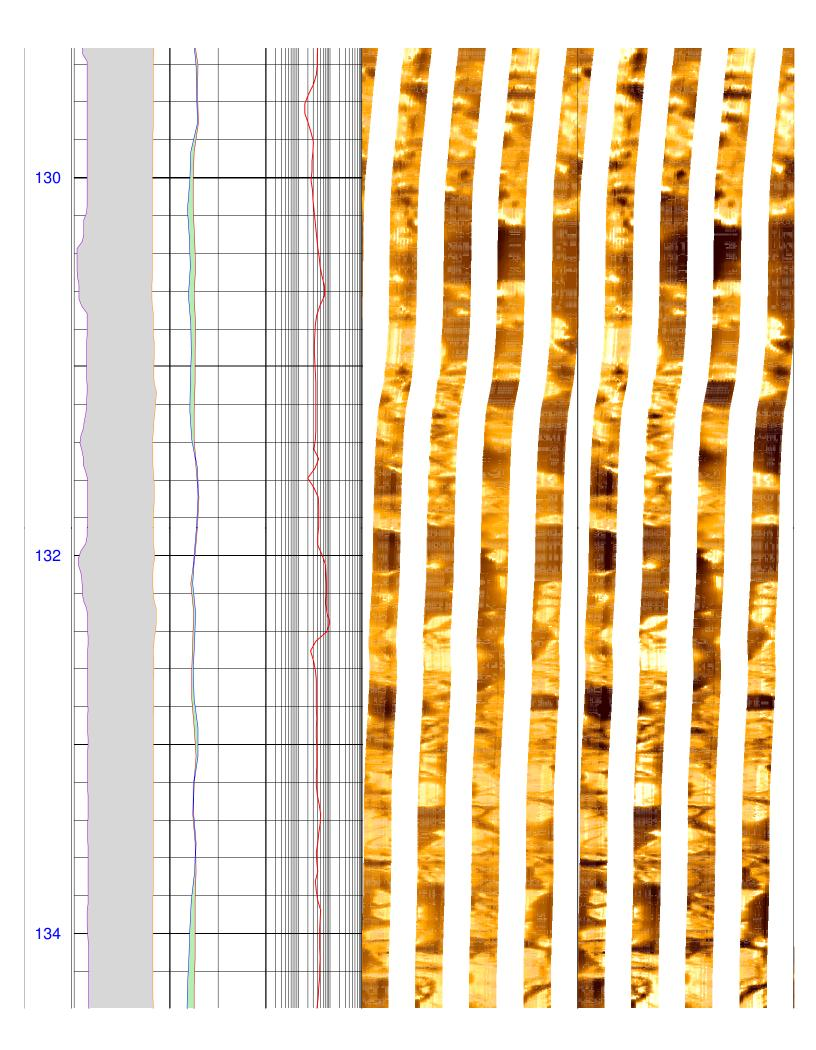


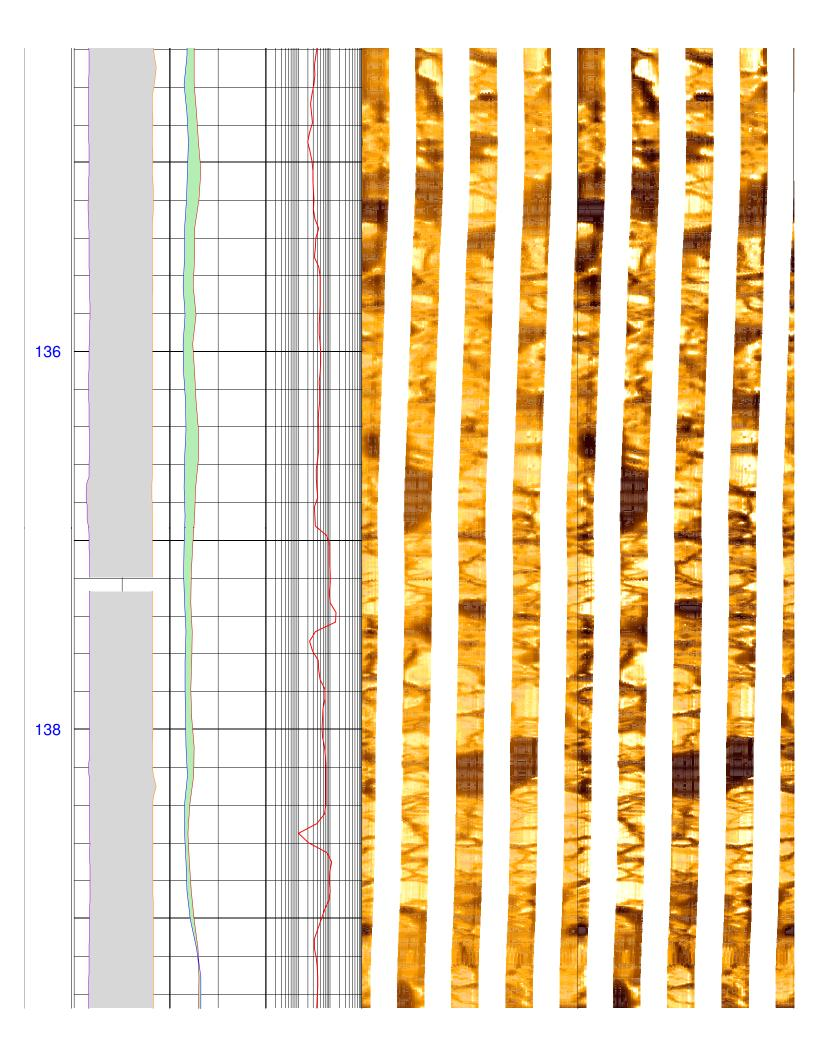


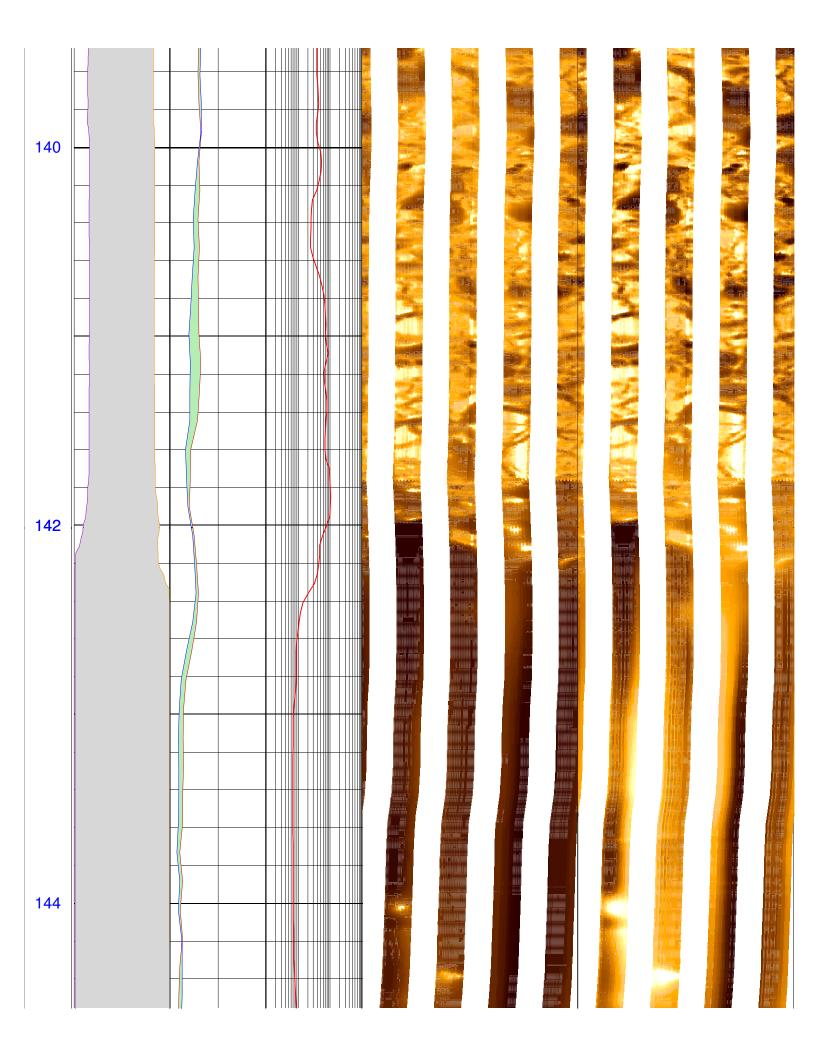





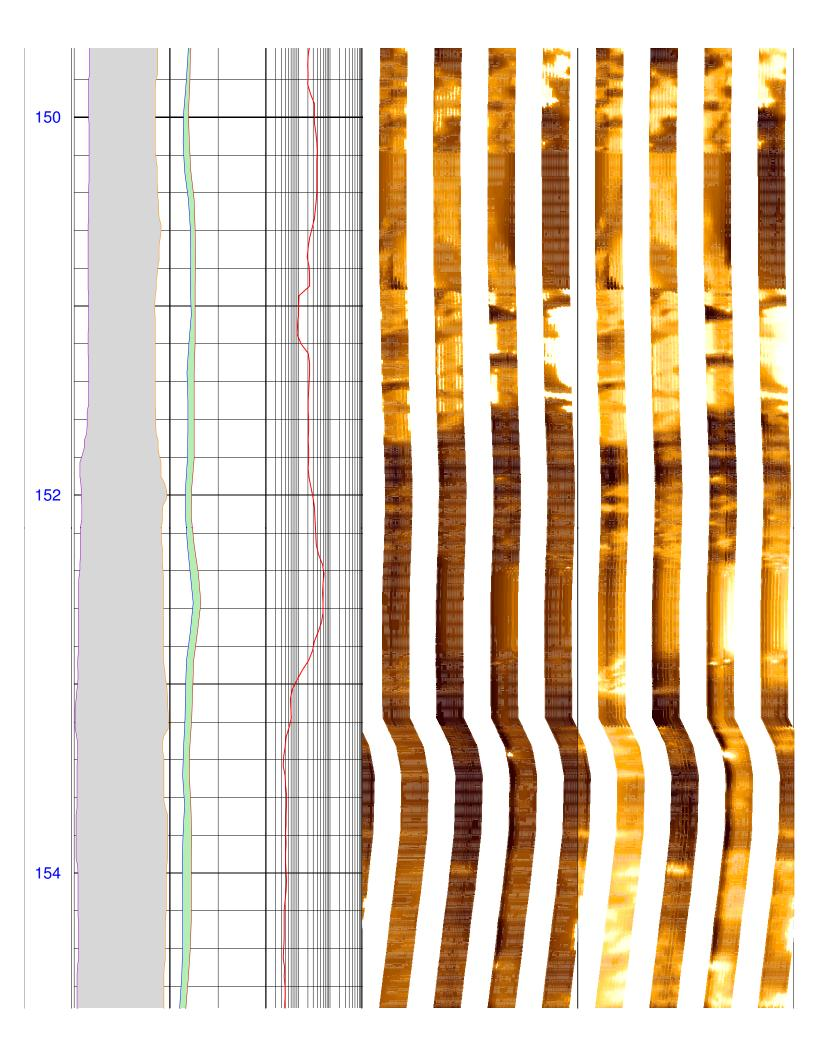


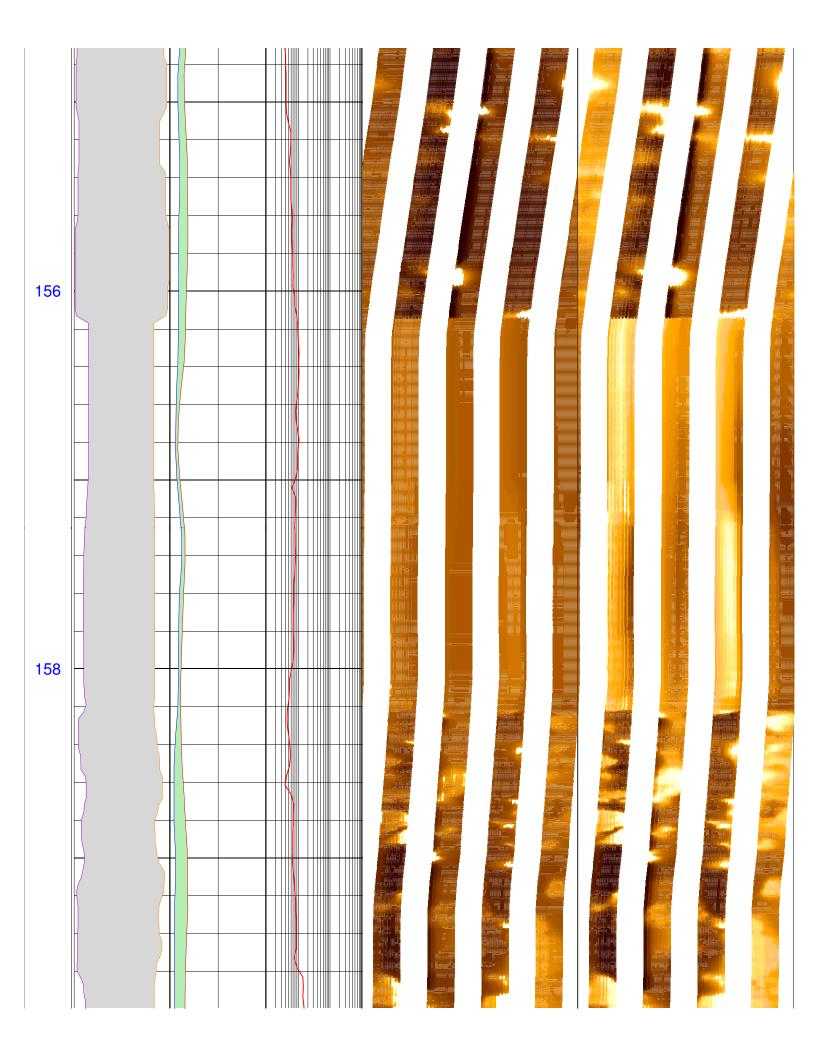


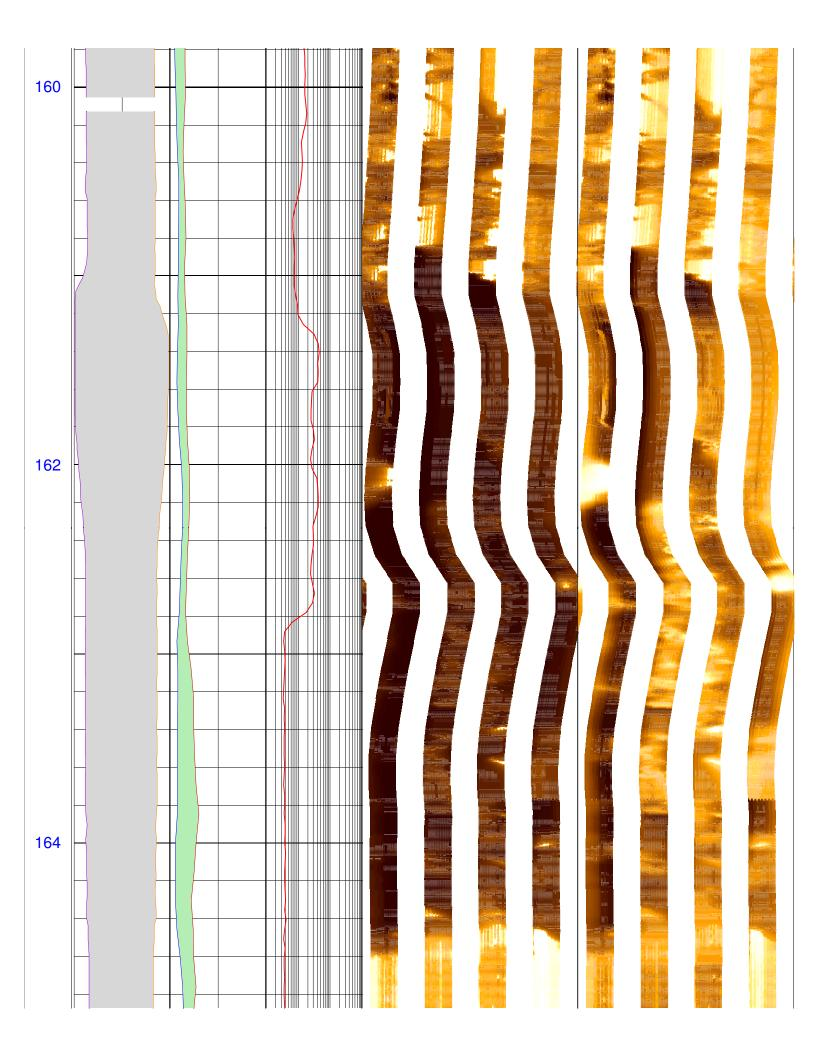


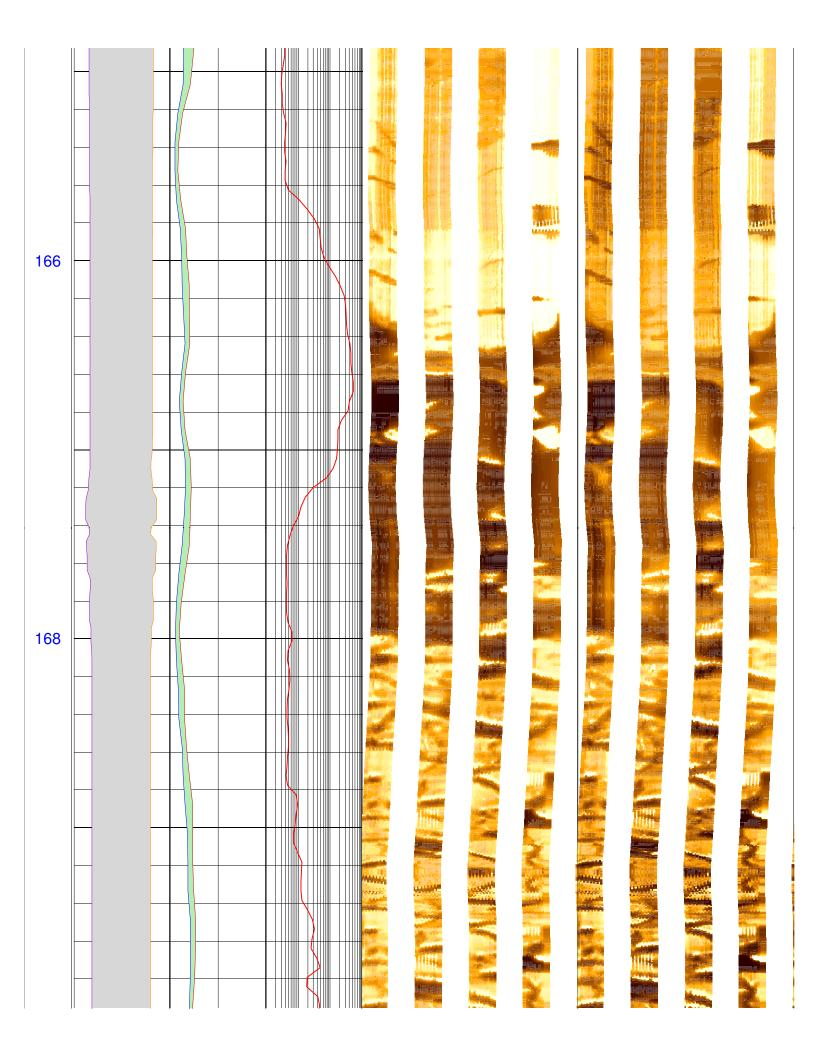


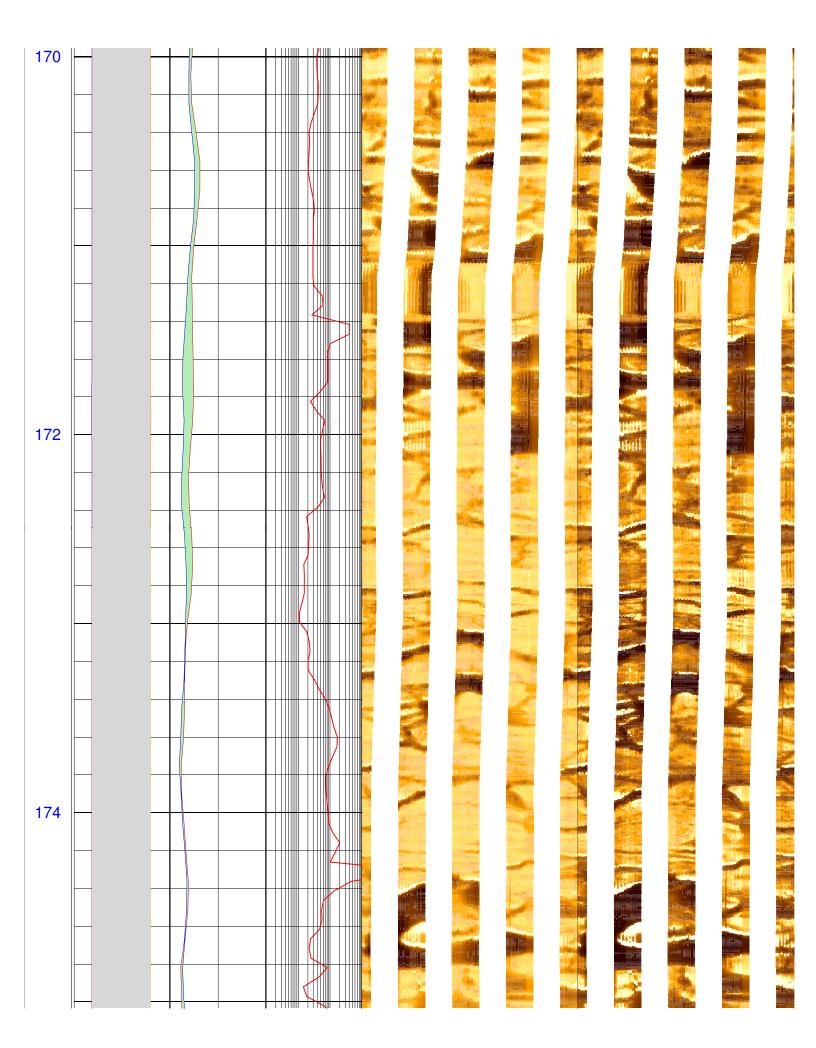


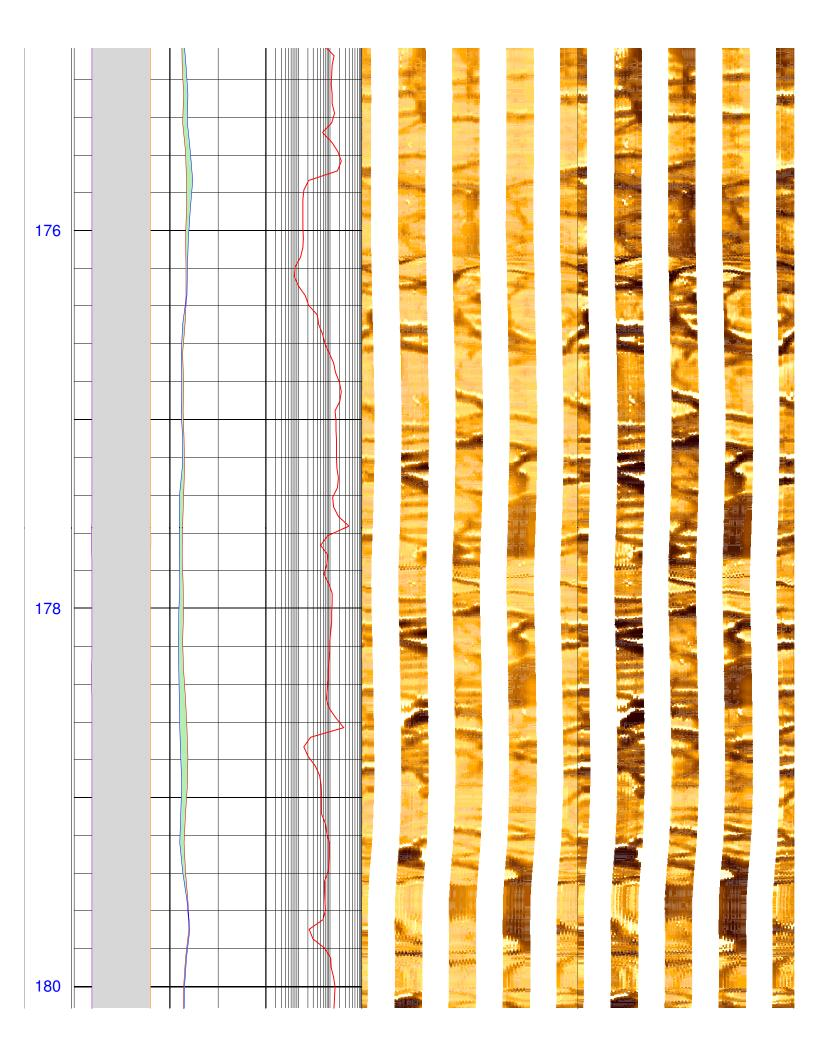


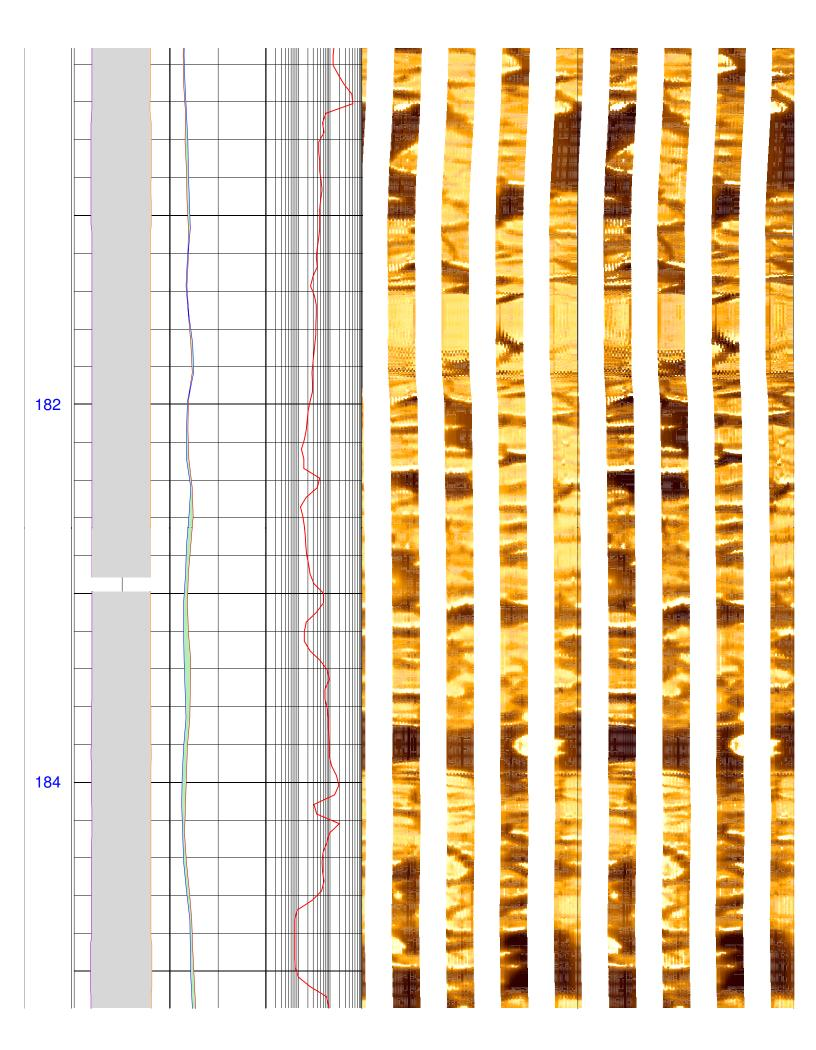





















C2 C2@FMS HSGR.FMS_ 0 (gAPI) 25