


	OLD				
	HERE	GL: -2571m	DF: 11m	KB: 11.3m	Elevations:
not		91.9343 W	Longitude:	6.7365 N	Latitude:
guara	The		solution	Rig- Joides Resolution	Well Location:
ntee th	well n		Processed at:		Job Number:
ne accur	ame, loc	11-Jun-2003	Date Logged:		Date Processed:
acy or corre	ation and bo				
ectness c	rehole refe			USA	COUNTRY:
of any in	erence dat			Atlantic	Ocean:
terpretatio	ta were fur		Φ	Mid Atlantic Ridge	FIELD:
on, and w	nished by		te 1272A	ODP Leg 209, Site 1272A	WELL:
e shall not,	the custome		Lamont-Doherty Earth Observatory	Lamont-Doherty E	COMPANY:
and we cannot, an except in the cas	er.				
e of					
				erger	Schlumberger


All interpretations are opinions based on inferences from electrical or other measurements and we cannot, and do not guarantee the accuracy or correctness of any interpretation, and we shall not, except in the case of gross or willful negligence on our part, be liable or responsible for any loss, costs, damages or expenses incurred or sustained by anyone resulting from any interpretations made by any of our officers, agents or employees. These interpretations are also subject to Clause 4 of our General Terms and Conditions as set out in our current Price Schedule.









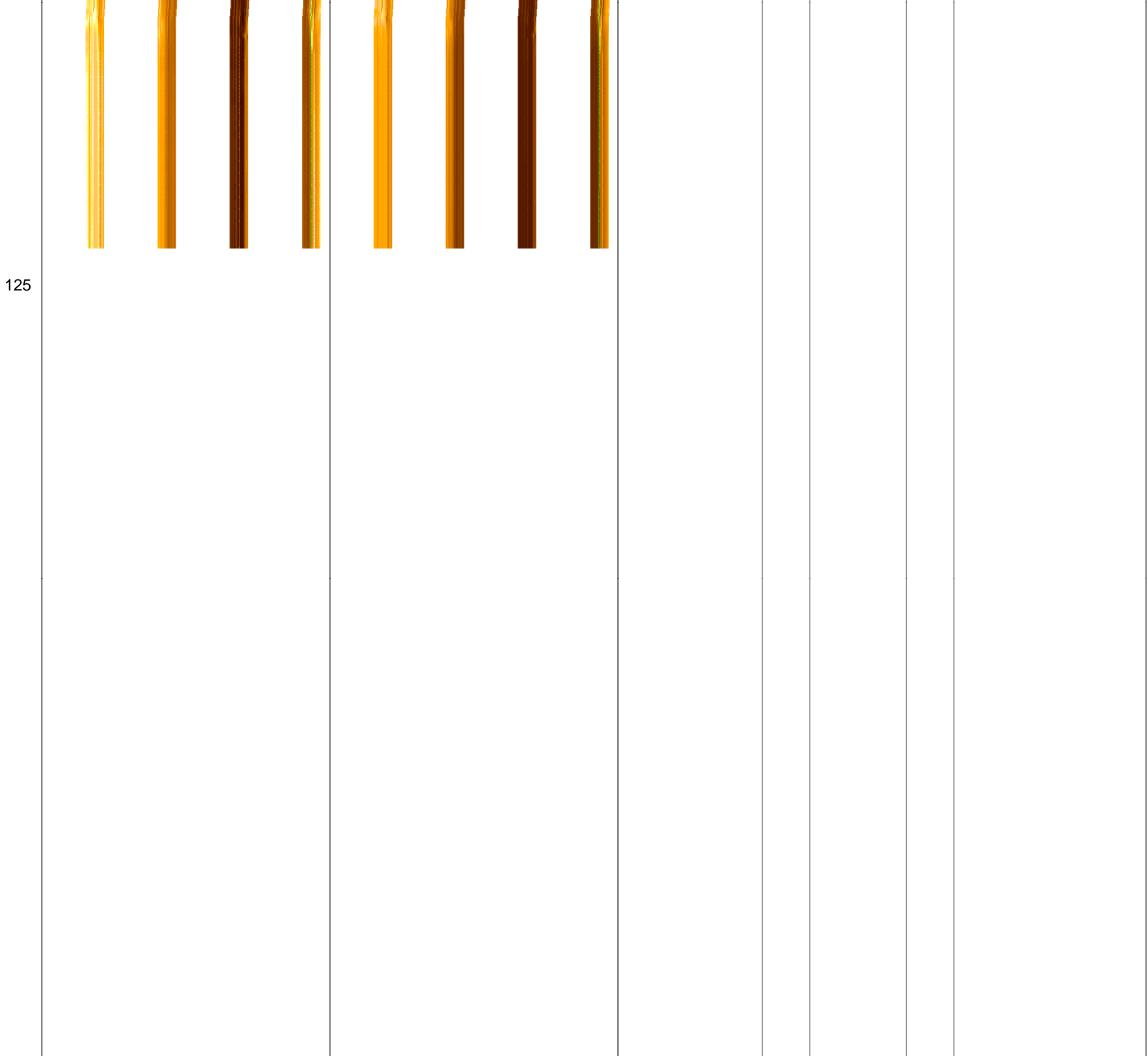








THE STATE OF THE PROPERTY OF T



135					
140 MD 1 : 20 m	FMS_DSI_013LUP FMS4 .DYNA [C1165610] Horizontal Scale: 1 : 10.341	FMS_DSI_013LUP FMS4 .STAT [C1165668] Horizontal Scale: 1 : 10.341 Orientation North	1	l	1

